

PLANNING COMMITTEE

18 June 2020

(Agenda Item 7)

PLANNING APPLICATION ITEMS

LOCATION PLANS

Report 1: 2019/0980/FUL

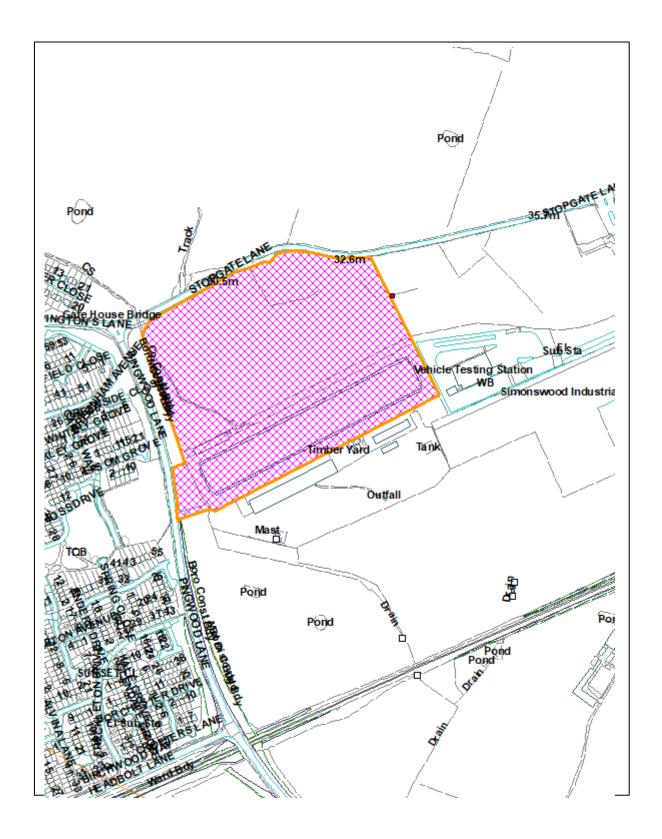
67 Gaw Hill Lane, Aughton, Ormskirk, L39 7HA.



[©] Crown Copyright. All Rights Reserved. Licence No. 100024309. West Lancashire Borough Council. 2019.

Report 2: 2019/0892/FUL

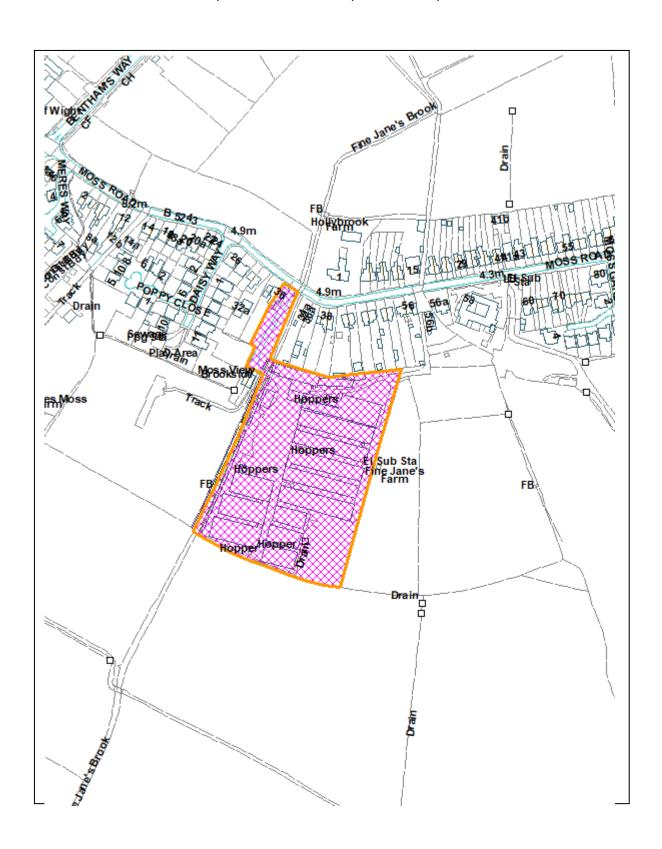
Land To The South Of, Stopgate Lane, Simonswood, L33 4YB.



© Crown Copyright. All Rights Reserved. Licence No. 100024309. West Lancashire Borough Council. 2019.

Report 3: 2019/0991/FUL

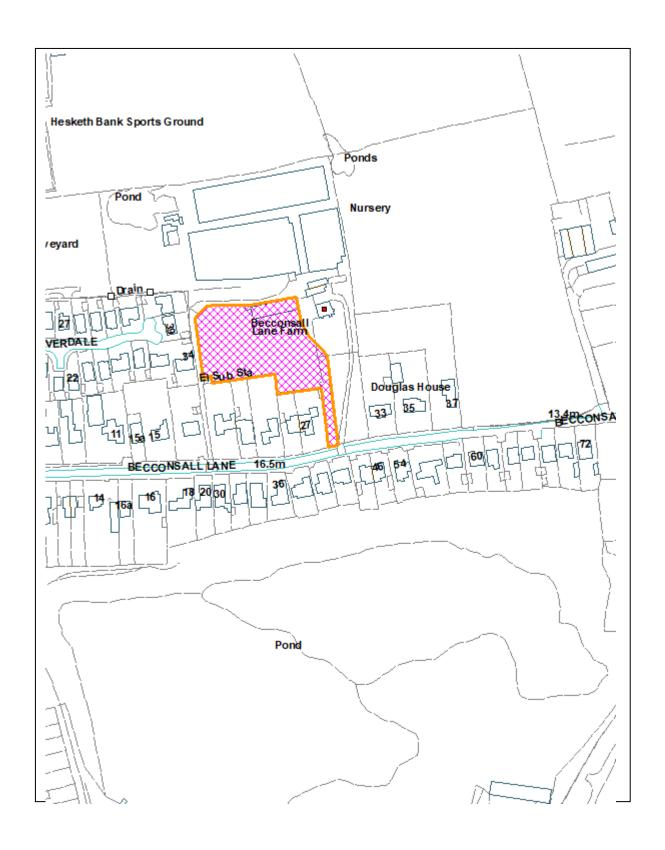
Fine Janes Farm, Moss Road, Halsall, PR8 4JG.



[©] Crown Copyright. All Rights Reserved. Licence No. 100024309. West Lancashire Borough Council. 2019.

Report 4: 2019/0867/FUL

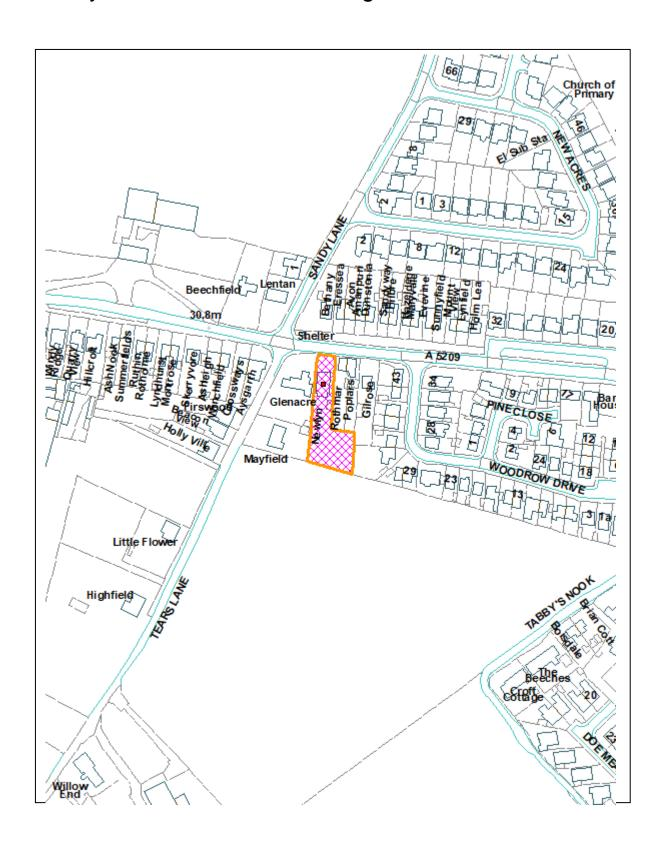
31 Becconsall Lane, Hesketh Bank, PR4 6RR.



© Crown Copyright. All Rights Reserved. Licence No. 100024309. West Lancashire Borough Council. 2019.

Report 5: 2020/0214/FUL

Newlyn, Course Lane, Newburgh, WN8 7LA



[©] Crown Copyright. All Rights Reserved. Licence No. 100024309. West Lancashire Borough Council. 2019.